# River Heights City

# COUNCIL MEETING AGENDA Tuesday, December 7, 2021

Notice is hereby given that the River Heights City Council will hold its regular council meeting beginning at 6:00 p.m., anchored from the River Heights City Office Building at 520 S 500 E.

The meeting will be held in person and through Zoom.

**Budget Workshop** 

**Ambassador Recognition** 

Adoption of Previous Minutes and Agenda

Reports and Approval of Payments (Mayor, Council, Staff)

**Public Comment** 

Adopt an Ordinance Granting an Electric Utility Franchise and General Utility Easement to Rocky Mountain Power

Discuss and Adopt an Ordinance to Change the Use Regulations in the City Code (Auto Repair)

Discuss and Adopt the General Plan

Repeal of River Heights City Ordinance 6-2021 (Moratorium)

Adjourn

To join the Zoom meeting:

https://us02web.zoom.us/j/83886567114?pwd=NXdnbGQ0UVJQUHVwdko2aVVZblNPUT09

Dial: 1 346 248 7799, Meeting ID: 838 8656 7114, Passcode: 991032

Posted this 2<sup>nd</sup> day of December 2021

Sheila Lind, Redorder

Those wishing to provide comments on any of the agenda items can do so by email to office@riverheights.org (by noon on the date of the meeting).

Attachments for this meeting and previous meeting minutes can be found on the State's Public Notice Website (https://www.utah.gov/pmn/).

In compliance with the American Disabilities Act, individuals needing special accommodations (including auxiliary communicative aids and services) during this meeting should notify Sheila Lind, (435) 770-2061 at least 24 hours before the

# River Heights City

- 1			
2			
3			Council Meeting
4			December 7, 2021
5			·
6			
7	Present:	Mayor	Todd Rasmussen
8		Council members:	Doug Clausen
9			Sharlie Gallup
10			Nancy Huntly
11			Chris Milbank
12			Blake Wright
13			
14		Recorder	Sheila Lind
15		<b>Public Works Director</b>	Clayten Nelson
16		Finance Director	Cliff Grover
17		Treasurer	Wendy Wilker, electronic
18			
19	Others Pres	ent:	Mayor Elect Jason Thompson, Councilmembers Elect Janet
20			Mathews and Tyson Glover, Mary and Ryan Seager, Mike
21			Jablonski, Noel Cooley, Rod and Bob Ellis
•.			
25	Electronica	lly Present:	Vern Fielding, Howard Demars, Cindy Schaub, Boyd
24			Humpherys
25			
26	Ambassado	rs and families:	Ken, Andrea and Andrew Bullen, Karen Green, Kelly and
27			Clark Hymas, Kim and Norah Rasmussen, Kaylinn, Wren,
28			Vivian and Lawson Gallup, Austin, Becket and Everett Ball,
29			Faye, Lydia and Crystal Walker, Penelope and Emily Heaton,
30			Addi and Jennifer Bentley, Ezra, Brooke and Levi Roberts,
31			Eila and Nate Bunderson,
32		_,	
33		The following m	notions were made during the meeting:
34			
35	Motion #1		
36			"adopt the minutes of the council meeting of November 30,
37	<del>-</del>	,	removal of the RMP agenda item." Councilmember Wright
38		ne motion, which passed with	Clausen, Gallup, Huntly, Milbank, and Wright in favor. No one
39	opposed.		
40	A.A12 U.A		
41	Motion #2		- ((a
42			"pay the bills as listed." Councilmember Milbank seconded the
43	motion, wh	ich passed with Clausen, Gallu	p, Huntly, Milbank, and Wright in favor. No one opposed.
} 			

Motion #3

 Councilmember Wright moved to "Adopt Ordinance 11-2021, An Ordinance to Change the Use Regulations in the City Code of River Heights, Utah as presented with a change in the footnote subscript 2 that a vehicle being transported to and from the premises, be parked outside of the building for no more than 14 consecutive calendar days." Councilmember Clausen seconded the motion, which carried with Clausen, Gallup, Huntly, Milbank and Wright in favor. No one opposed.

Motion #4

Councilmember Wright moved to "adopt the General Plan Land Use Map, General Plan Land Use and Sensitive Area Map, with the removal of the commercial designation on the property located at the intersection of 100 E 700 S, and the Annexation Declaration Map, all dated December 2021." Councilmember Clausen seconded the motion, which carried with Clausen, Gallup, Huntly, Milbank and Wright in favor. No one opposed.

Motion #5

Councilmember Wright moved to "adopt Ordinance 12-2021, Repeal of River Heights City Ordinance 6-2021." Councilmember Clausen seconded the motion, with Clausen, Gallup, Huntly, Milbank and Wright in favor. No one opposed.

Minutes of the Meeting:

The River Heights City Council met at 6:00 p.m. in the Ervin R. Crosbie Council Chambers in the River Heights City Building on Tuesday, December 7, 2021, for their regular council meeting.

<u>Budget Workshop:</u> Mayor Rasmussen gave some training on running a meeting. Then he turned the time over to FD Grover for general budget training. Mr. Grover suggested budget adjustments in January.

<u>Ambassador Recognition:</u> Councilmember Gallup showed a short video of the activities the ambassadors planned and participated in during the past year. Mayor Rasmussen handed out Mayor's Coins and Councilmember Gallup presented certificates to each of the ambassadors.

Councilmember Clausen led in the Pledge of Allegiance.

Adoption of Previous Minutes and Agenda: Minutes for the November 30, 2021, meeting were reviewed. Mayor Rasmussen explained that the city attorney had a few changes to the Rocky Mountain Power ordinance. RMP would like their attorney to review the changes before adoption. After this happens, the ordinance will be back on the agenda.

Councilmember Clausen moved to "adopt the minutes of the council meeting of November 30, 2021, and the evening's agenda, with the removal of the RMP agenda item." Councilmember Wright seconded the motion, which passed with Clausen, Gallup, Huntly, Milbank, and Wright in favor. No one opposed.

Reports and Approval of Payments (Mayor, Council, Staff):

Public Works Director Nelson didn't have anything to report.

Treasurer Wilker

She presented and answered questions regarding the list of bills to be paid.

Councilmember Clausen moved to "pay the bills as listed." Councilmember Milbank seconded the motion, which passed with Clausen, Gallup, Huntly, Milbank, and Wright in favor. No one opposed.

Councilmember Huntly didn't have anything.

## Councilmember Milbank

- 4

ا آي

- He brought attention to the drawings of the city square in the Drive, done by Design West. He
  planned to have further discussion on it at a later date. Mayor Rasmussen would like to see more
  people involved.
- BioWest is waiting for Forsgren Engineering to finish up some work before they can move forward on the Stewart Hill Park Plan.

Councilmember Clausen didn't have a report.

### Councilmember Gallup

- She spent some time watching the crossing guards and gave them some pointers. She'd like them
  to do some more training.
- She has called the sheriff to see if they could come patrol during school hours.

#### Recorder Lind

Reminded that newsletter items are due by December 15.

<u>Public Comment:</u> Mike Jablonski thanked those on the council for their service, as well as the mayor. He explained that he and his wife spent a lot of their time this year drafting written comments. He noted that the recent General Plan maps drafts show a trail on their property. They wished someone had approached them to discuss this. He reiterated their strong desire to not have their property be considered for PUD. It was VERY important to them. He felt it was unreasonable for the council to consult an attorney before not labeling their property as PUD.

Tyson Glover felt more time should be spent on the General Plan maps so the new council members can have time to review them. He discussed 400 South and how it looks currently. There are homes that front it the entire length. There are two undeveloped acres owned by the Robinetts. Mr. Glover didn't feel they should be restricted to no homes fronting the street. He wasn't sure why they wanted to designate 400 as a collector road. Councilmember Wright informed he had talked with Mr. Robinett numerous times about the implications of 400 South going through the property he currently owns. He is well aware.

Adopt an Ordinance Granting an Electric Utility Franchise and General Utility Easement to Rocky Mountain Power: Postponed.

Discuss and Adopt an Ordinance to Change the Use Regulations of the City Code (Auto Repair):

Councilmember Wright discussed his proposed word changes in regard to auto repairs. He consulted with Planning Commissioner Chair Levi Roberts and Planning Commission Member Cindy Schaub to get their opinion on the planning commission's intent. They verbally gave their blessing on his proposal.

Councilmember Huntly felt it was overly restrictive to only allow a fixed car on the property for two days. Mr. Wright explained that these auto repair situations will be in residential areas. The Planning Commission was also concerned about the look of the vehicles. Ms. Huntly asked for a two-week allowance to give more generosity to those who are trying to make a living. Mayor Rasmussen pointed out it's hard to administer this type of situation when someone is repairing and selling cars.

Commissioner Schaub said the gentleman who recently applied for a CUP is flipping cars. They were concerned it may end up looking like a used car lot, in a residential zone.

Jason Thompson said if it's a buy and flip business then there needs to be a limit. If its repairs, a different set of questions would need to be asked.

Councilmember Clausen suggested no longer than 10 days for a car sitting out. Councilmember Milbank acknowledged the time will probably be stretched. He noted the ordinance shouldn't be tailored to one specific individual.

Councilmember Gallup read the conditions on Landon Meacham's Conditional Use Permit. Councilmember Milbank pointed out his location is back behind storage buildings and out of view.

 Councilmember Wright read from the city code concerning street parking of recreational vehicles.

Councilmember Wright moved to "Adopt Ordinance 11-2021, An Ordinance to Change the Use Regulations in the City Code of River Heights, Utah as presented with a change in the footnote subscript 2 that a vehicle being transported to and from the premises, be parked outside of the building for no more than 14 consecutive calendar days." Councilmember Clausen seconded the motion, which carried with Clausen, Gallup, Huntly, Milbank and Wright in favor. No one opposed.

<u>Discuss and Adopt the General Plan:</u> Mayor Rasmussen's intent was to adopt at least one map tonight and put off the document adoption until a later meeting. He felt they weren't ready to do it all in one meeting. Councilmember Wright agreed he could use more time to review the document. He has been spending time with the engineer on getting the maps changed with the items they discussed at the last meeting. He pointed out the written narrative, pertaining to the maps, may need to be adjusted based on their discussion tonight.

Councilmember Wright began a discussion on the Land Use Map by reading a response from the city attorney regarding a spot zone question from the last meeting. He basically said the General Plan designations would be okay to be shown in a checkerboard fashion since they are not creating real zones and didn't feel the city would be at risk to do so. Councilmember Milbank asked if, by so doing, they were giving a citizen their way. Councilmember Huntly replied that because the Jablonski/Johnson property is located along the river she didn't think it was considered a spot zone. Zoning the entire area as a PUD would result in a high density overall. She didn't think the city needed to maximize PUD zoning. She saw the property as geographically distinct. Councilmember Clausen agreed. Councilmember Milbank pointed out the transportation map, which showed a road going through his property and asked if the city was going to listen to those property owners.

Mike Jablonski clarified he was not asking for anything more than what they already have and have always had. It is the best interest of future generations that the property remain as is.

Councilmember Wright reported that he visited with Dixie Wilson about their property at 100 East 700 South. She told him they had previously considered rezoning their property as commercial. They hadn't done it up to this point because they didn't want to pay higher property taxes before they were ready to have their property developed. Mr. Wright preferred to pull the commercial label off the property for now until they can make the change in the document. Another public hearing may need to be held before they label it on the maps.

Discussion was held on the Transportation Map. Councilmember Milbank wasn't sure why they accommodate traffic in the way that they do. The road lines through his property have an immediate effect on his property. He felt it unfair to entertain and prioritize a citizen request on the Jablonski/Johnson property without allowing it for all. Councilmember Wright clarified the intent of the Planning Commission was to preserve an easement for future roads. It didn't mean it would end up this way. He understood Mr. Milbank's concern. It is ultimately the council's decision on whether the connections to 700 and 800 South are worth it. Councilmember Milbank suggested waiting for another 10 years, when the General Plan is revised again, to make the road designations. Mayor Rasmussen saw it as a protection for the landowner to know the future plans, so they would know where to place a house. It would prevent having to infringe on people's properties in the future.

Councilmember Clausen asked, when 400 South is made a through street would the whole road need to be ripped up and widened because it's designated as a collector road? Councilmember Wright felt they should relook at their definition of a collector street. Mayor Rasmussen reminded there are COG funds for collector roads.

Tyson Glover felt the zoning map should be established and then go back to the transportation maps. The city engineer can produce a transportation model, which would help them make better recommendations. Councilmember Milbank agreed that a study would make it seem less like decisions were being made on a whim by the Planning Commission. Mayor Rasmussen suggested if a road isn't needed in the future, they should still preserve a right of way for whatever the future holds.

Councilmember Wright felt the council should adopt only the Land Use and Sensitive Area maps until they work through the other maps by gathering more information.

Councilmember Wright discussed the changes on the proposed trails. The Annexation Map hadn't changed.

Councilmember Wright moved to "adopt the General Plan Land Use Map, General Plan Land Use and Sensitive Area Map, with the removal of the commercial designation on the property located at the intersection of 100 E 700 S, and the Annexation Declaration Map, all dated December 2021." Councilmember Clausen seconded the motion, which carried with Clausen, Gallup, Huntly, Milbank and Wright in favor. No one opposed.

Review of the General Plan document will take place later.

Repeal of River Heights City Ordinance 6-2021 (Moratorium): Councilmember Wright felt that because the R-PUD ordinance, and the waterway setback had been adopted and now the General Plan Land Use Map approved, the moratorium could be lifted.

Councilmember Wright moved to "adopt Ordinance 12-2021, Repeal of River Heights City Ordinance 6-2021." Councilmember Clausen seconded the motion, with Clausen, Gallup, Huntly, Milbank and Wright in favor. No one opposed.

Mayor Rasmussen asked the group if they wanted to meet on December 21 to make some headway on the General Plan. They all agreed to not have another meeting in December. Mayor Rasmussen asked the outgoing council to give their comments to the incoming council. Councilmember Milbank pointed out that the Planning Commission had gone through the document thoroughly and doubted there would be much that needed to be changed.

The meeting adjourned at 8:30p.m.

Todd A. Rasmussen, Mayor

200 A Ramer

Sheila Lind, Recorde

River Heights City Bills To Be Paid  December 7, 2021										
Payee	Description	Admin.	P&Z	Parks/Rec	Pub. Safety	Com. Aff.	Roads	Water	Sewer	Total
American General Life Insurance Caselle, Inc. Fizz Bodily	Annual Life Insurance Clayten Monthly Billing Santa for City Christmas Tree Lighting	\$91.69		\$170.75		\$100.00	\$170.75	\$170.75 \$91.66	\$170.75 \$91.65	\$683. \$275. \$100.
Foresight Surveying Freedom Mailing IPACO, Inc.	Drone for Lower Well Monthly Billing Snow Plow Part	\$165.00				<b>\$100.00</b>	\$26.25	\$940.00 \$55.00	\$55.00	\$940
Rocky Mountain Power School Outfitters	Electricity Tables per Purchase Order	\$335.64		\$58.07 \$2,267.48			\$1,273.32	\$2,909.50	\$26.03	\$4,626 \$2,267
Secure Instant Payments Sharlie Gallup	Monthly Billing Movie Night, Tree lighting	\$14.90		07.60		\$99.41	07.40	\$14.90	\$14.90	\$44. \$99.
The Clean Spot Verizon Wireless Xerox	Scraper & Carpet Defoamer Monthly Billing Monthly Usage Billing	\$54.82 \$77.10		\$7.60			\$7.60	\$7.60 \$54.82	\$7.61 \$54.84	\$30. \$164. \$77.
Page 1 SubTota		\$739.15		\$2,503.90	\$24.24	\$199.41	\$1,477.92	\$4 244 23	\$420.78	\$9,609

Approved by email

River Heights City Bills To Be Paid						December 15, 2021						
Payee	Description	Admin.	P&Z	Parks/Rec	Pub. Safety	Com. Aff.	Roads	Water	Sewer	Total		
ACE Banners Signs Graphics Bear River Health Department Chemtech-Ford, Inc. Daines & Jenkins Janet Mathews Off Premise Catering Providence Logan Irrigation Thomas Petroleum Upper Case Printing, Ink.	Vehicle Graphics Youth Council Parade Water Coliform Testing Nitrate Testing Legal Fees Merrill Fence Elected Training Christmas City Dinner Water Annual Fees Fuel for City Vehicles Utility Postcards	\$93.75 \$60.00 \$1,254.50 \$244.80		\$106.93		\$480.00	\$106.94	\$40.00 \$21.00 \$3,672.50 \$106.94 \$81.60	\$106.94 \$81.60	\$480.00 \$40.00 \$21.00 \$93.75 \$60.00 \$1,254.50 \$3,672.50 \$427.75 \$408.00		
1 2 3 4 4 5 6 6 7 8 8 9												
1 2 3 4 5 6 6 7 8 9												
0 1 2 3 4 5 6 7												
8 9 0 1 2 3 4 5 6		\$1,653.05		\$106.93		\$480.00		\$3,922.04	\$188.54	\$6,457.50		
		Personal of the Section Commission (Commission Commission Commissi			PROFESSOR AND ADDRESS OF THE PROFESSOR ASSESSMENT AND ADDRESS ASSESSMENT ASSESSM							

Approved by email

Davisa	T						December	21, 2021	,	
Payee.	Description	Admin.	P&Z	Parks/Rec	Pub. Safety	Com. Aff.	Roads	Water	Sewer	Tota
Sharlie Gallup	Dog Boarding Rayne Teusher Billed Legal General Plan, Old Church, Spot Zor Gas New Tires 2019 Dodge Ram Water Consumption Ambassador Christmas Party - Etc.	\$35.00 \$942.00 \$3,033.90		\$550.00 \$114.31	\$150.00	207.51	\$107.21 \$776.60	\$347.96 \$388.30 \$169.07		\$55 \$3 \$15 \$94 \$3,71
Utah Local Government Trust	WCF Monthly	\$12.07		\$18.53		\$96.51	\$56.58	\$71.66	\$75.43	\$96 \$234
Page 1 SubTotals		\$4,022.97		\$682.84	÷\$150.00	\$96.51	\$940.39	3976.99		

approved by email

River Heights City	Bills To Be Paid		0	December 29, 2021						
Payee	Description	Admin.	P&Z	Parks/Rec	Pub. Safety	Com. Aff.	Roads	Water	Sewer	Total
Payee				Parks/Rec	<b>Pub. Safety</b> \$2,034.00	Com. Aff. \$150.00			\$24.32 \$12,631.04 \$28.22	\$72.96 \$2,461.44 \$29,506.80 \$84.69 \$235.70 \$176.43 \$0.00 \$0.00
38 39 40 41 42 43 44 45 46 Page 1 SubTotals		\$17,382.19			\$2,034.00	\$150.00		\$288.25	\$12,683.58	\$32,538,02

ovember 30, 2021		Cash Balance B	ly Fund			
		10/31/21	11/30/21	Net Change	% of Total	
General Fund		527,604.60	345,011.68	(182,592.92)	13.46%	
Capital Projec	ts Fund	313,085.05	402,382.55	89,297.50	15.70%	
Water Fund		957,003.37	969,433.44	12,430.07	37.83%	
Sewer Fund		851,767.73	845,525.05	(6,242.68)	33.00%	
Total Cash Ba	lance	2,649,460.75	2,562,352.72	(87,108.03)	100.00%	
					% Of	% Of
		_		Unexpended	Budget	Time
erus (Burka) et eri uit et e	TTM - WI (goth) College William - 1	YTD Actual	Annual Budget	Budget	Incurred	Incurred
		244 022 20	000 005 00	GEA 883 73	32.47%	41.92%
Revenue	•	314,922.28	969,805.00	654,882.72	32.47%	41.3270
Expenditures	Administrative	79,080.48	192,550.00	113,469.52	41.07%	41.92%
	Office	8,223.68	26,040.00	17,816.32	31.58%	41.92%
	Community Affairs	11,290.37	25,550.00	14,259.63	44.19%	41.92%
	Planning & Zoning	541.86	3,205.00	2,663.14	16.91%	41.92%
	Public Safety	31,928.72	218,910.00	186,981.28	14.59%	41.92%
	Roads	60,274.92	146,500.00	86,225.08	41.14%	41.92%
	Parks & Recreation	25,206.93	73,850.00	48,643.07	34.13%	41.92%
	Sanitation	74,720.99	150,000.00	75,279.01	49.81%	41.92%
	School Building	4,401.41	33,200.00	28,798.59	13.26%	41.92%
	Transfer To CP Fund	100,000.00	100,000.00	-	100.00%	
Total Expendi	tures	395,669.36	969,805.00	574,135.64	40.80%	41.92%
•	Over Expenditures	(80,747.08)		80,747.08		
THE REPERIE	over expenditures	(00)/ 11100)				
Capital Projects F	und.		2 4	28		- 170
Revenue		261.21	3,000.00	2,738.79		41.92%
Reimburseme	ent Income	-	-	-		
Transfer Fron	n General Fund	100,000.00	100,000.00	-		
Expenditures	Administrative	~	22,000.00	22,000.00		41.92%
•	Parks & Recreation	13,866.05	150,000.00	136,133.95		41.92%
	Roads	65,319.69	272,400.00	207,080.31		41.92%
		-	· <u>-</u>	-		41.92%
Total Expendi	itures	79,185.74	444,400.00	365,214.26		41.92%
•	Over Expenditures	21,075.47	(341,400.00)	(362,475.47)		
5						
Water Fund		204 762 42	457.002.00	162 240 57	64.50%	41.92%
Revenue	,	294,762.43	457,003.00	162,240.57	19.48%	
Expenditures		98,773.54	507,140.00	408,366.46	13.48%	41.32%
Net Revenue	Over Expenditures	195,988.89	(50,137.00)	(246,125.89)		
Sewer Fund	4			* ***		
Revenue		162,670.58	402,703.00	240,032.42	40.39%	41.92%
Expenditures		99,579.26	438,890.00	339,310.74	22.69%	41.92%
·•	Over Expenditures	63,091.32	(36,187.00)	(99,278.32)		

199,408.60

(427,724.00)

(627,132.60)

**Net Revenue Over Expenditures - Combined** 

OVERALL CITY ENTER GOALS

- EXPAND PARKING (34 DESIGNATED STALLS)

- MAINTAIN MATURE VEGETATION

- PROVIDE MORE CONNECTIONS - PROVIDE SMALL PAVILION STRUCTURE

PUBLIC WORKS DEPARTMENT PARKING

- PROVIDE OPPORTUNITY FOR FUTRE EXPANION CITY OFFICE

- PROVIDE MULTI USE SPACE FOR APPLE DAYS

- USE EXISTING PARKING INFRASTRUCTURE

- ADD PICKLEBALL COURTS

- ADD SMALL PLAYGROUND

design west architects

Piver Heights



RIVER HEIGHTS OITY CENTER MASTER PLAN - SITE PLAN

## Ordinance 11-2021

# AN ORDINANCE TO CHANGE THE USE REGULATIONS IN THE CITY CODE OF RIVER HEIGHTS, UTAH

Whereas it was determined a change should be made to the use regulations land use chart of the River Heights City Code and,

Whereas the River Heights City Planning Commission held a duly noticed public hearing on Tuesday, November 9, 2021.

Be it ordained by the River Heights City Council that the following change is made to the River Heights City Code:

Į

10-12-1: USE REGULATIONS Table 1, Land Use Chart

Change asterisk "\*" shown on 71. Professional Office to a superscript 1 "1".

Add: "83. Auto Repair<sup>2</sup>". Show as conditional "C" in the residential "R" and agricultural "A" zones and permitted "P" in the commercial "C" zone.

Change the note under 82 to be under 83 and read, "(Lines 84-90 intentionally left blank)" Change the notes at the end of the table to read:

"Only a structure that is residential in appearance and maintains the character of the existing neighborhood in style and heights can be used for a professional office in a residential zone. An office building that is commercial in appearance cannot be constructed in a residential zone. (4-2010, 7-13-10) (1-2015, 6-23-15) (1-2016, 3-22-16) (4-2018, 10-9-18) (3-2020, 5-19-20)

<sup>2</sup> A maximum of two (2) vehicles to be repaired may be on the premises at any given time and must be repaired within an enclosed building. A vehicle being transported to or from the premises may be outside of the building for no more than two (2) consecutive days. Proper containment and disposal of all hazardous materials must be in accordance with state regulations."

\*\*Fourteen\*\* (14)\*

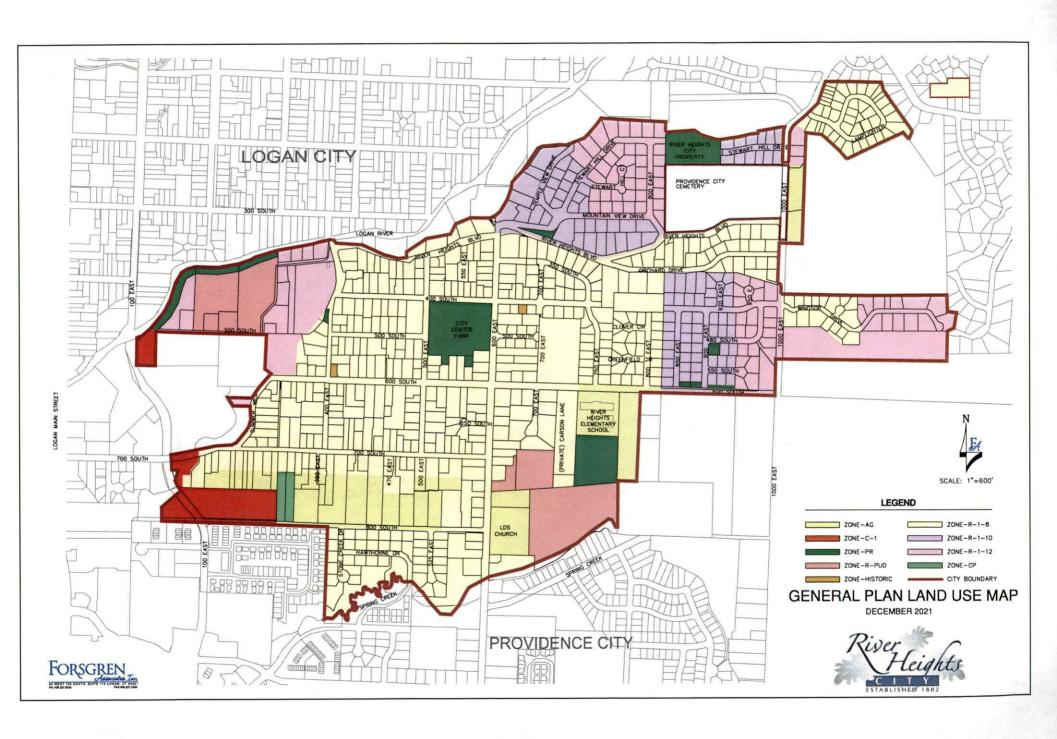
\*\*Calendar\*\*

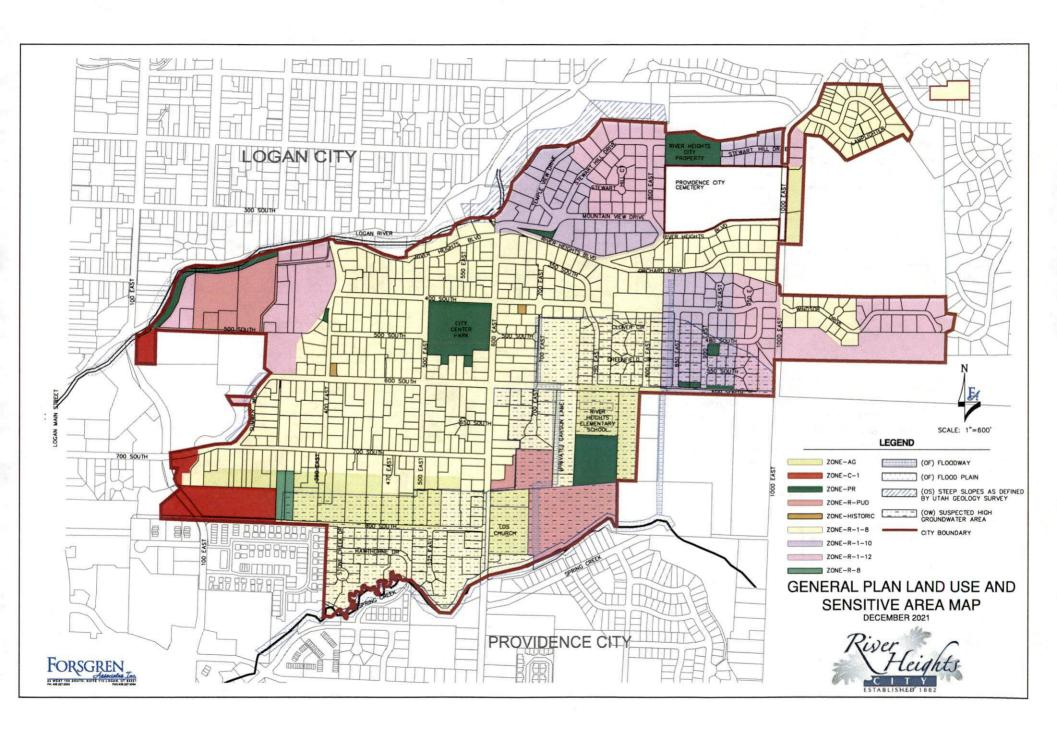
Adopted this 7th day of December 2021 and effective upon publication.

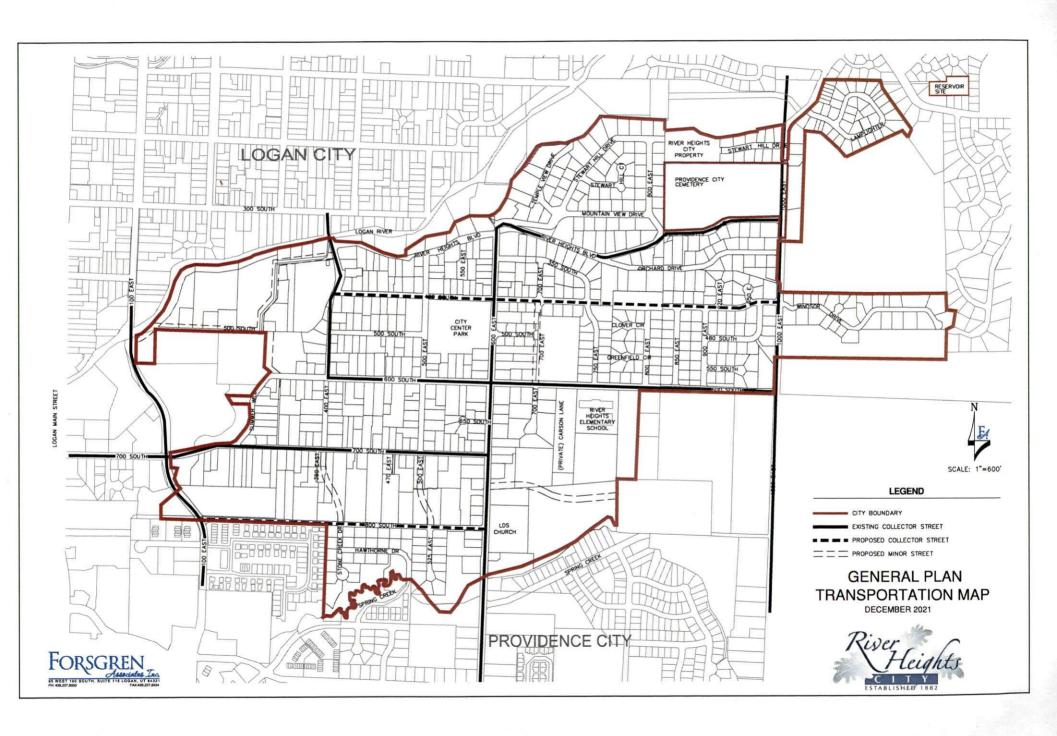
Todd Rasmussen, Mayor

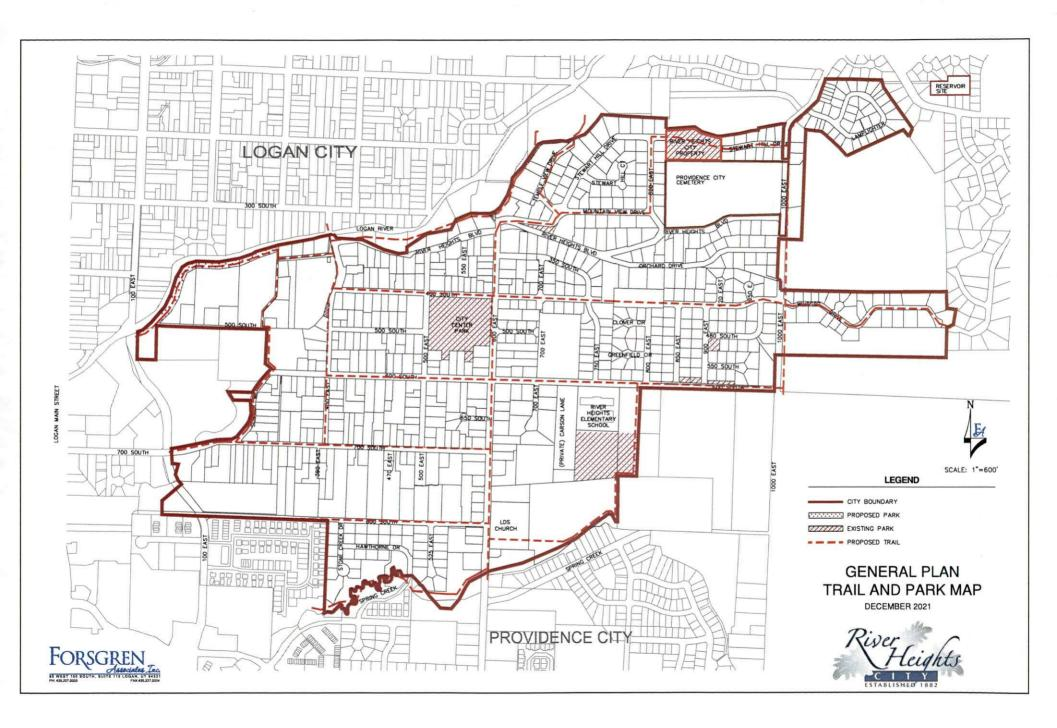
ATTEST

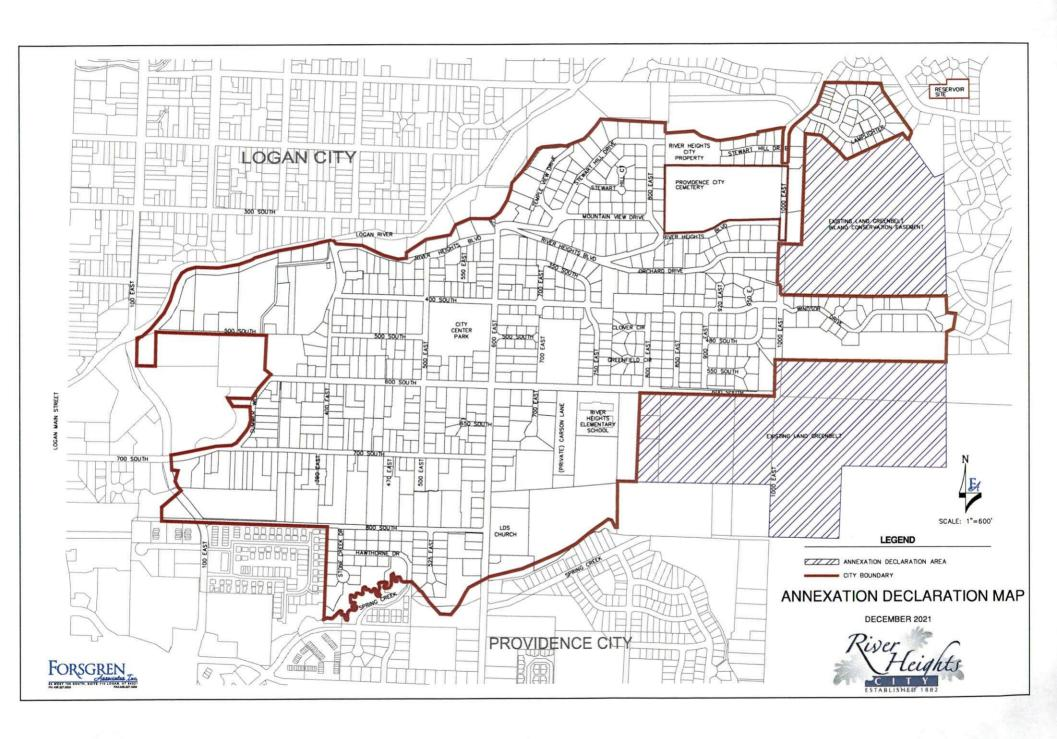
Sheila Lind, Recorder











# **Ordinance 12-2021**

## REPEAL OF RIVER HEIGHTS CITY ORDINANCE 6-2021

WHEREAS, on August 3, 2021, the City of River Heights, Cache County, State of Utah, passed and adopted Ordinance 6-2021 because of the critical need to identify and establish appropriate easements, rights-of-way, for public utility lines and to establish standards and practices that protect health, safety and welfare of the resident of the City of River Heights, and update any necessary ordinances, which facilitate appropriate and orderly future development of land within the city boundaries; and,

WHEREAS, the City Council determined and found that there was a compelling countervailing public interest in imposing a temporary land ordinance in the form of a moratorium on any construction or development in certain areas of the City of River Heights until such easements or rights-of-way can be established, and necessary ordinances can be adopted;

WHEREAS, the City Council imposed a moratorium up to six months on subdivision applications and any land use applications related to subdivision to allow time for adequate master planning and a comprehensive review and revisions of the applicable ordinances pursuant to Utah Code Ann. Section 10-9a-504 of the following areas located within River Heights City;

The lands between 100 East and 400 East, and between 300 South and 700 South, much of which is referred to as the Riverdale area; The lands currently zoned Agricultural adjacent to 800 South and the currently-zoned Commercial area between 100 East and 600 East; The lands between 600 East and 800 East and approximately 700 South and to the city boundary line to the south. This property is often referred to as the Lois Weston Family property and property owned by The Church of Jesus Christ of Latter-day Saints; and Parcel 02-025-0015 between 700 East and 750 East north of 600 South referred to as the Todd Weston Family property.

WHEREAS, River Heights City's needs set forth in Ordinance 6-2021 and identified above no longer requires the moratorium to remain in place.

NOW, THEREFORE, BE IT ORDAINED, by the Council of River Heights City, Cache County, State of Utah, as follows:

- Effective immediately upon enactment of this ordinances River Heights City Ordinance 6-2021
  passed and adopted on August 3, 2021 implementing a moratorium for up to six months is
  hereby repealed.
- 2. This Ordinance shall become effective immediately upon publication or posting as set forth by State law.

ADOPTED AND PASSED, by the RIVER HEIGHTS CITY COUNCIL this 7 <sup>th</sup> day of December 2021.	]
Todd A. Rasmussen, Mayor	
ATTEST:	
Sheila Lind, City Recorder	